# The impact of groundwater on the Middlewich Eastern Bypass project

Josh Dunlop Engineering Geologist, Jacobs

10th Jan 2023 – West Midlands Regional Group

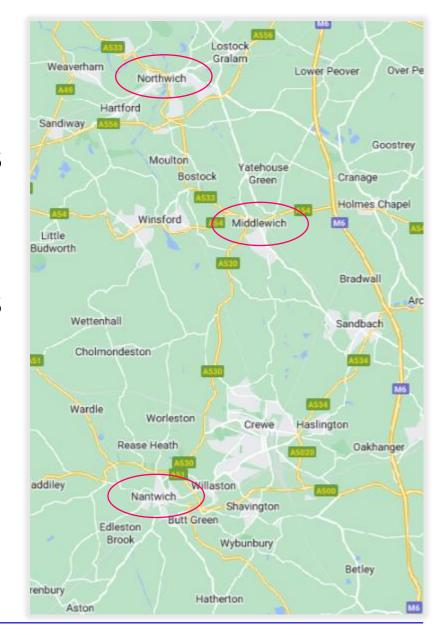
#### Introduction

- BSc Geological Sciences University of Leeds
- MSc Engineering Geology University of Leeds
- Soil Engineering Geoservices Ltd (2016-17)
- Jacobs (2019-Present)
- Glossop Award Winner 2021
- Engineering Group of Geological
  Society Early Careers Lead (2022)



#### Introduction

- The Romans called Middlewich "Salinae"
- According to Collins English Dictionary, "wich" refers to a salt producing town
- The four Cheshire "wiches" (Northwich, Leftwich, Middlewich and Nantwich) are known as the Domesday wiches, recorded as salt producing towns in the Domesday Book of 1086
- 57% of the salt used in British cooking is produced by British Salt in Middlewich (Saxa brand)



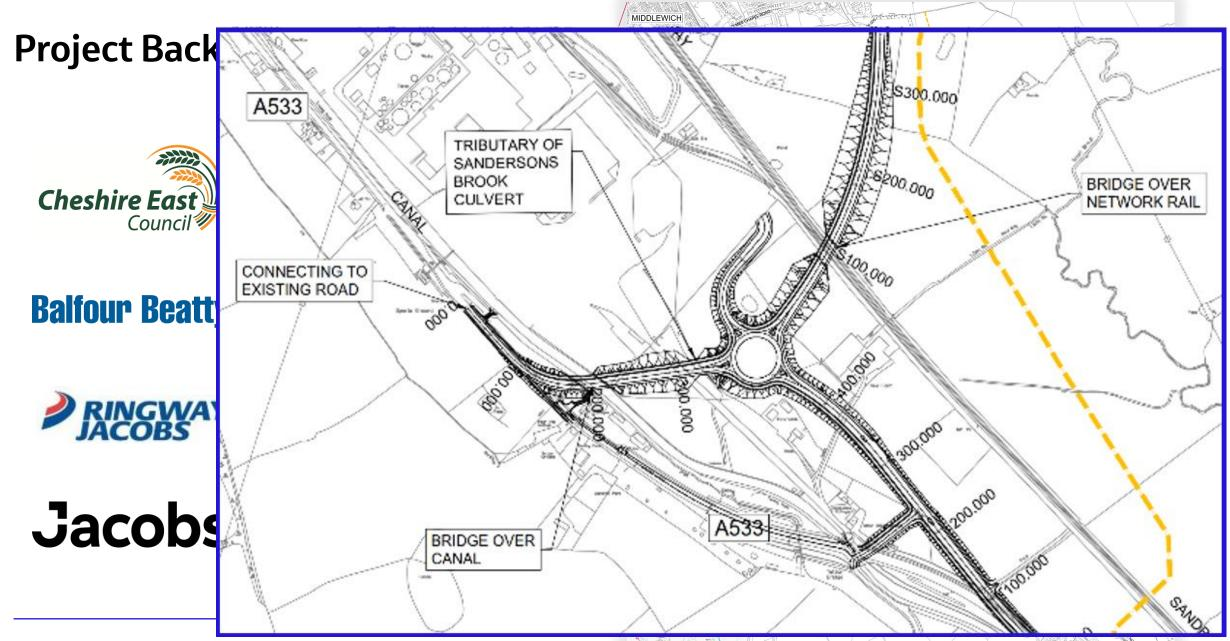
# Agenda

- 1. Project Background
- 2. Ground Model and Groundwater
  - i. Stratigraphy
  - ii. Halite dissolution and mechanisms
  - iii. Geohazards
- 3. Groundwater Impact
  - i. Anthropogenic
  - ii. Glaciation
- 4. Ground Investigation
  - i. Strategy
  - ii. Results and Interpretation
- 5. Potential Future Impact on the Site
- 6. Conclusions









# Stratigraphy

- Triassic evaporite and mudstones
- Wet rockhead
- Dissolution geohazard voids

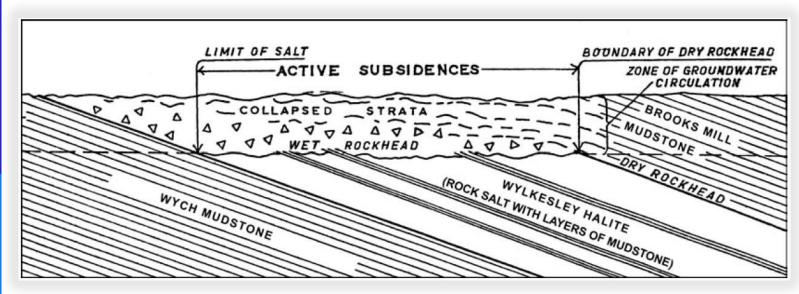


Figure from Worsley, 2008

Ma	GROUP	FORMATION	STAGE
ima	GROOP	FORMATION	STAGE / AGE RHAETIAN (part)
210-		Blue Anchor	Krizici iziv (pair)
220 -	a 4	Brooks Mill Mudstone	NORIAN
230 -	MERCIA MUDSTONE	Wilkesley Halite	CARNIAN
		Wych Mudstone	LADINIAN
		Byley Mudstone	
		Northwich Halite	ANISIAN
		Bollin Mudstone	(part)
240		Tarporley Siltstone	

Figure adapted from Wilson, 2003

#### **Dissolution Mechanism**

 Five main karstic rocks in the UK; dolomite, limestone, chalk, gypsum and salt

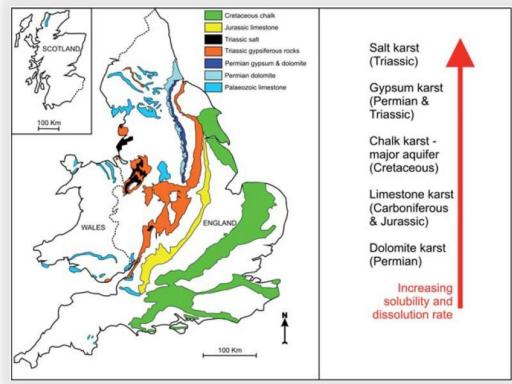


Figure from Cooper, Farrant and Price, 2010



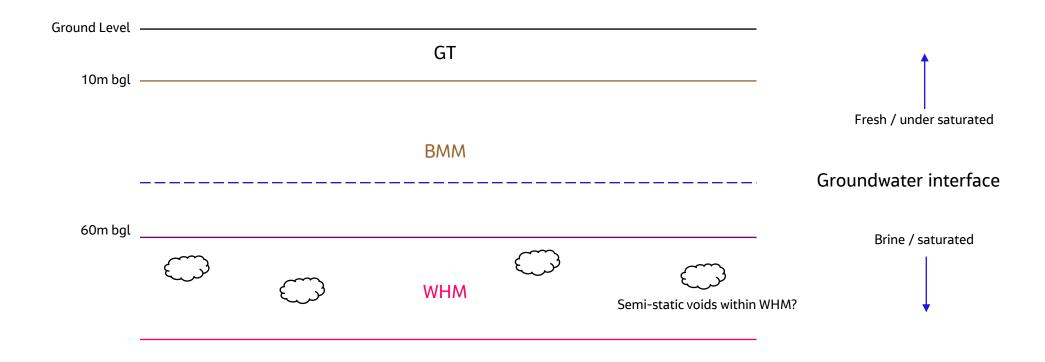
Video from BGS YouTube Channel, 2013





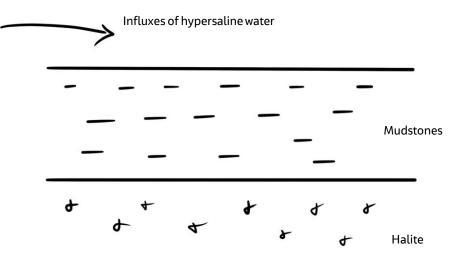
### **Dissolution Mechanism**

- The relative density of fully saturated brine is  $1.2 \rightarrow$  freshwater floats on top of it
- Interface forms a "protective blanket"

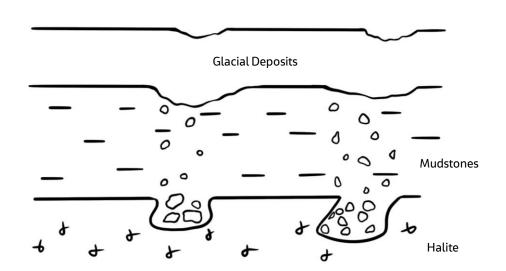


### Geohazards

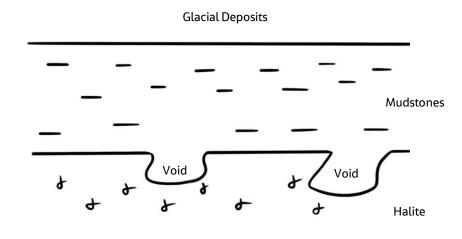
 Geological processes associated with previous dissolution



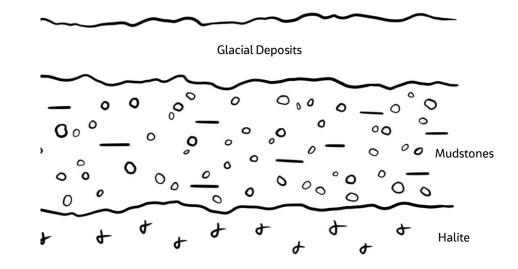
1. Initial Deposition (Triassic)



3. Localised dissolution and upward migration (Anthropogenic)



2. Formation of voids within halite

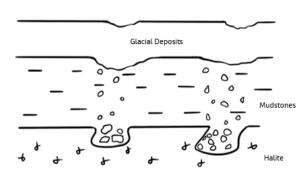


4. Regional subsidence with large drawdown of brine interface

# **Localised - Anthropogenic**

- Brine extraction from 1800s to 1970s
- Frequent catastrophic collapse

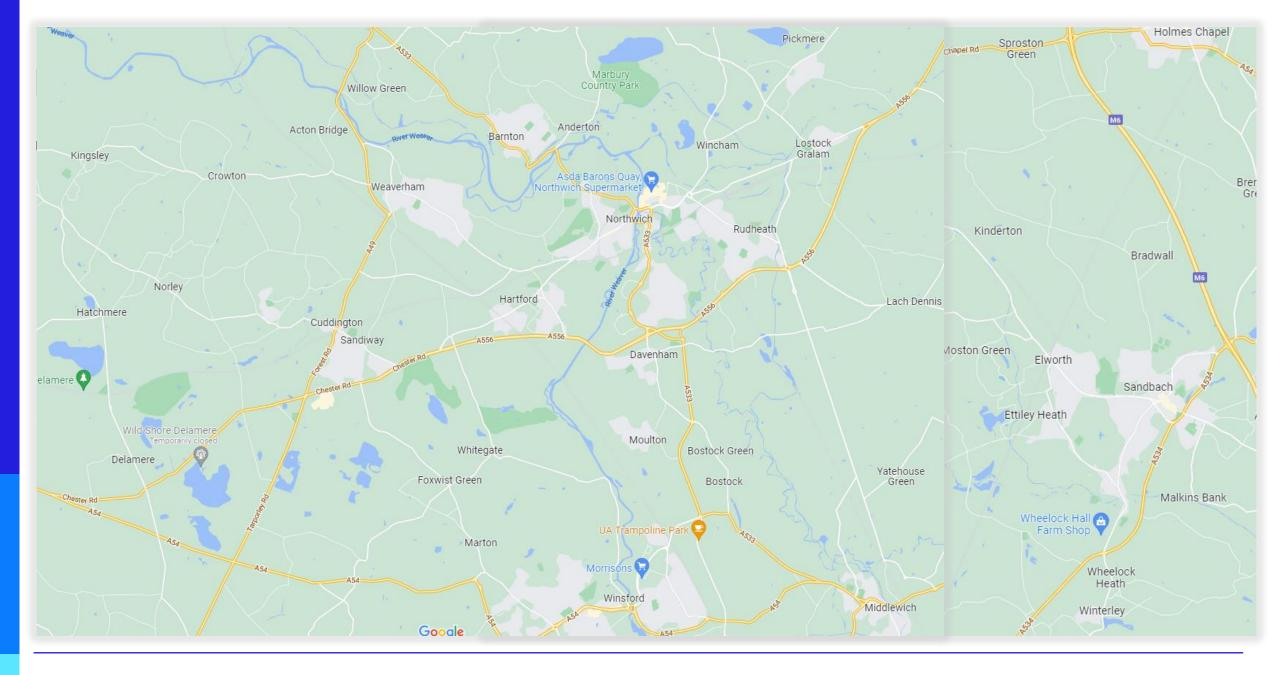






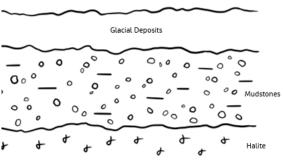
Photographs from Worsley, 2008

11 Groundwater impact ©Jacobs 2023

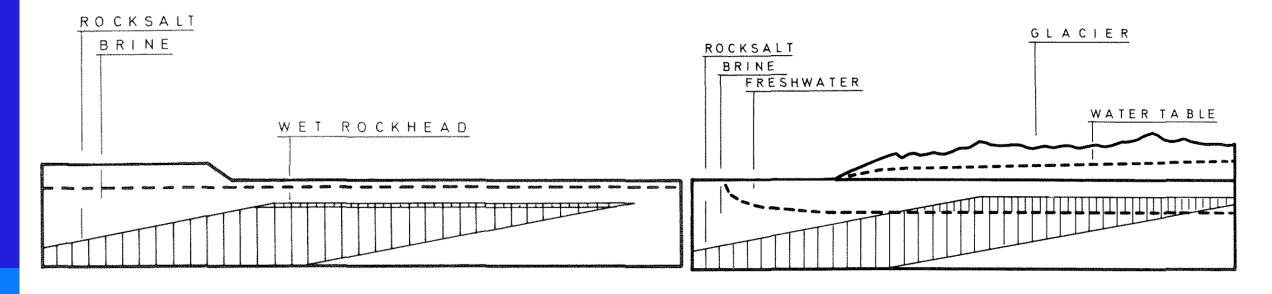


12 Groundwater impact ©Jacobs 2023

# **Regional - Glaciation**



Lowering of interface with major head of water during glacial retreat



Post-Glacial rebound of saline interface.

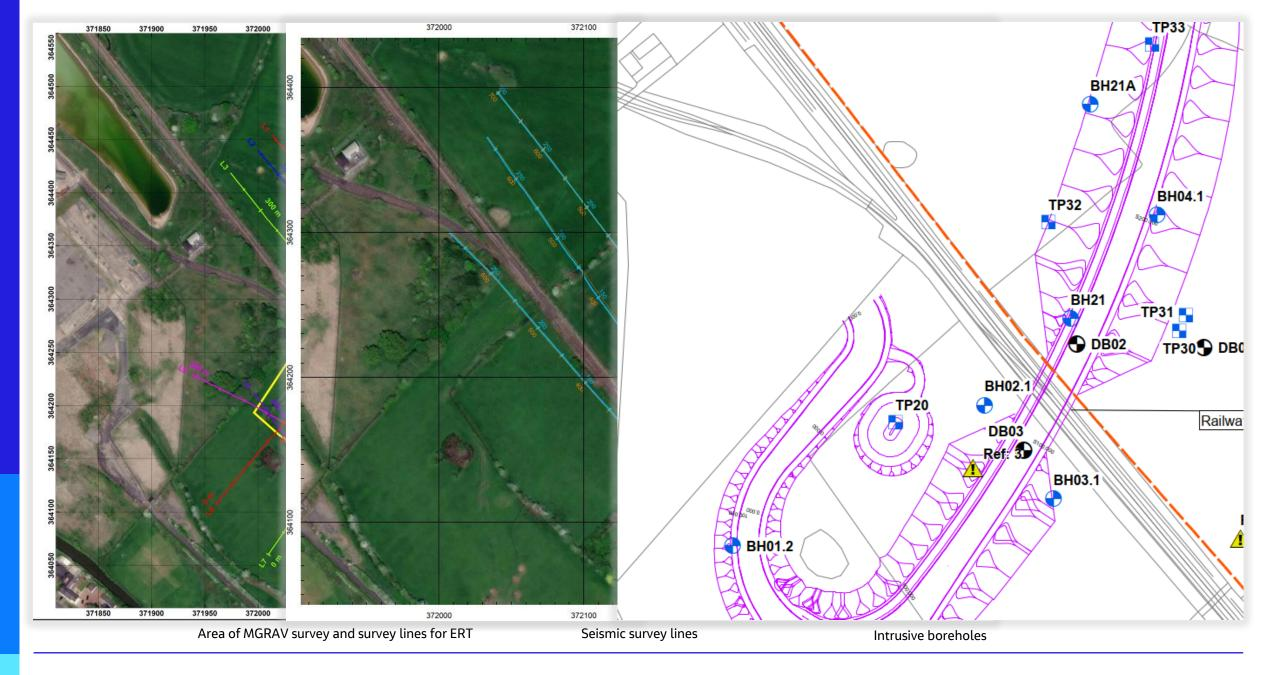
Emplacement of Glacial freshwater.

Figures from Howell and Jenkins, 1974

## **Ground Investigation Strategy**

- There isn't masses of freely available literature or previous GI case studies
- Used multiple techniques for a "lines of evidence" approach
- Started at desk study any movement shown on LiDAR data? Ponds appearing and disappearing on historical maps? Are any of these near the proposed bridges.
- Phases of GI scheduled to best determine where to locate boreholes
  - Phase 1 "Surface Geophysics"
  - Phase 2 "Deep intrusive and downhole geophysics"
  - Phase 3 "Shallow intrusive"
- Results from each phase informed the subsequent phases for a targeted GI

Ground Investigation Strategy ©Jacobs 2023



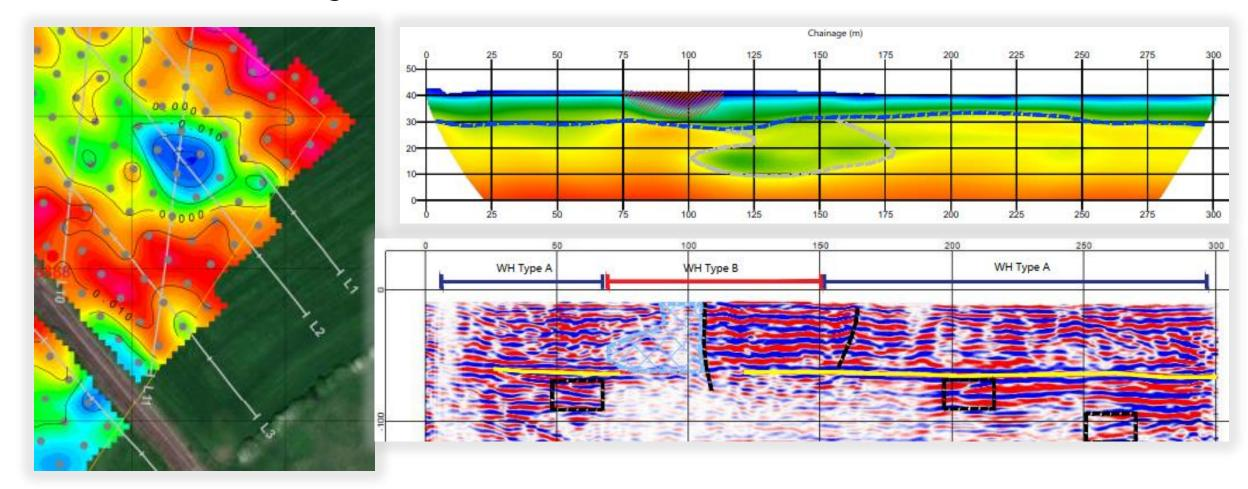
15 Ground Investigation Strategy ©Jacobs 2023



16 Ground Investigation Strategy ©Jacobs 2023

# **Ground Investigation – Localised Subsidence**

Non-intrusive investigation



17 Ground Investigation ©Jacobs 2023

# **Ground Investigation – Regional Subsidence**

Intrusive investigation

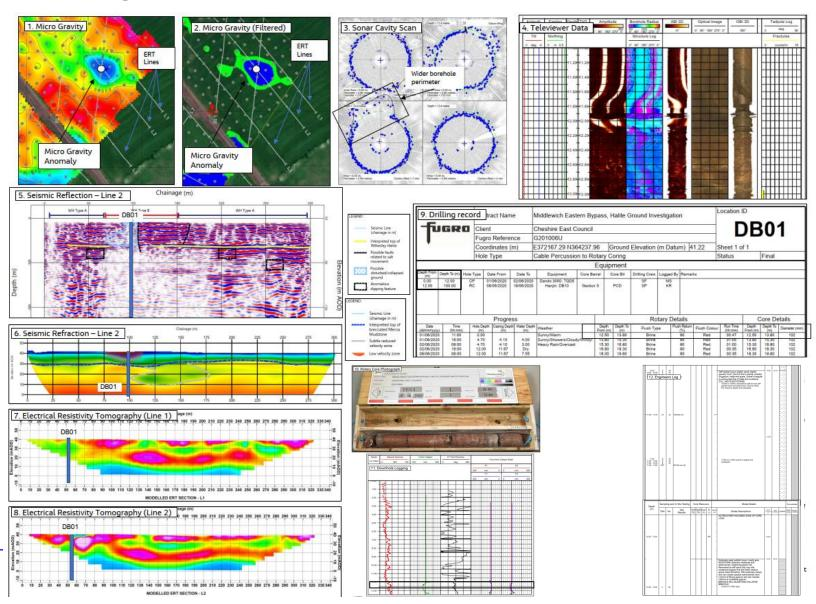




18 Ground Investigation ©Jacobs 2023

## **Ground Investigation – Assessing Void Risk**

- Zones of core loss >0.5m were assessed
- All the lines of evidence used to determine whether zones of core loss were possible voids or the result of drilling disturbance.
- Conclusions on void risk is currently confidential



## **Historical Groundwater Impact - Recap**

- Regional dissolution has developed the collapse breccia
- Anthropogenically induced dissolution has developed local subsidence features

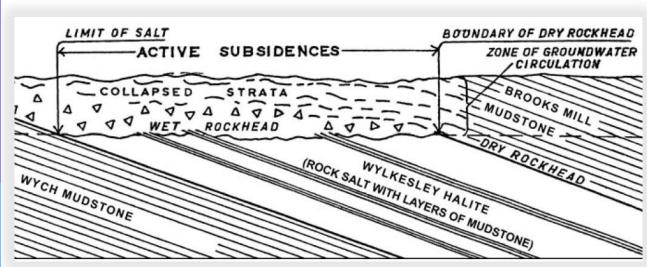


Figure from Worsley, 2008

20





Groundwater Impact ©Jacobs 2023

## **Potential Future Groundwater Impact**

21

 James Hutton's principle of uniformitarianism – "The present is the key to the past" (+ future)

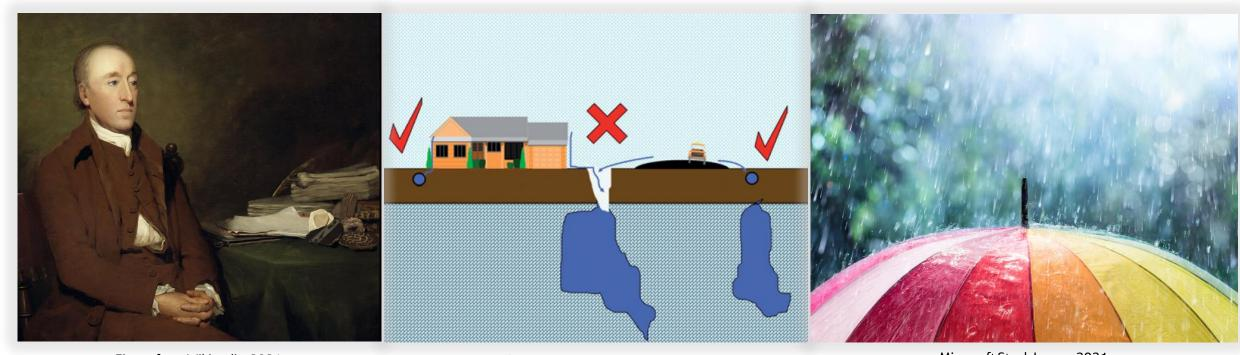


Figure from Wikipedia, 2021 Figure from Cooper, Farrant and Price, 2010 Microsoft Stock Image, 2021

Potential Future Impact ©Jacobs 2023

## **Summary**

- The impact of groundwater has been profound on the Middlewich site
- Changes to the groundwater regime has led to dissolution of the Wilkesley Halite Member
- Dissolution has led to collapse in the overlying Brooks Mill Mudstone
- Ground investigation agrees with the hypothesis
- Latent background risk associated with soluble strata



#### **Conclusions**

23

Groundwater has had a profound impact on the surface geomorphology and subsurface characteristics of the stratigraphy beneath Middlewich

Understanding the geological and groundwater processes that have induced historical dissolution is fundamental in assessing the future risk of subsidence at Middlewich

Conclusions ©Jacobs 2023



#### **CALL FOR VOLUNTEERS!**

## Engineering Group of the Geological Society -Early Career Subcommittee

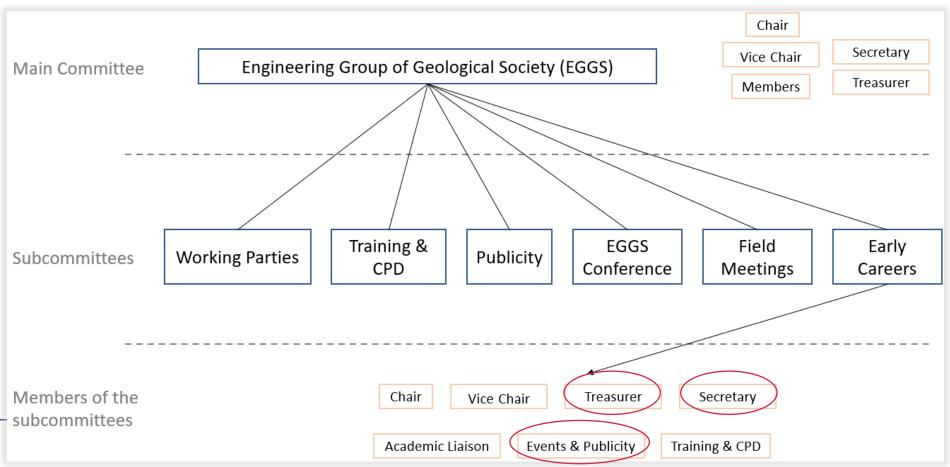


Currently asking for volunteers to fill vacancies on the EGGS EC subcommittee.

4 people have expressed interest for the 7 roles (although none of the roles are confirmed).

Contact for info:

Josh.Dunlop@jacobs.com or speak to me afterwards



Any Questions?











